






Wednesday, March 29, 2023



# Welcome to Hickory!

Centrally located on I-40, 1 hour from 3 other Metro areas





Population **43,532** 



<1 hour from Blue Ridge Parkway



<1 hour from Charlotte-Douglas International Airport

#### **Catawba River**

The City of Hickory is located in the upper basin of the Catawba River. Our location comes with the responsibility to care for the river for everyone who utilizes these resources.







# **Areas of Service**



#### With our water plant we service:

- Hickory
- Long View
- Brookford
- Conover
- Claremont
- Town of Catawba Caldwell County

- Maiden
- Denver
- Portions of Alexander County,
  - Burke County,







THE REAL PROPERTY.

City of Hickory


# Water Treatment Plant



City of Hickory Water Plant



Water
Treatment Labs



Water
Treatment Basin




Drinking water
Exceeds all
EPA standards



Original system dates back to 1904 and portions are still in service.






The Kiwanis Park Charles D. Dixon Memorial splashpad was built in 2016 and has been serving the citizens of Hickory and visitors to the area for 7 years. The City operates and maintains this pad.

The Riverwalk is part of a multi-part bond referendum project. One of those projects is the Hickory Trail, a 10-mile multi-use path which includes the Riverwalk.



# Recreational Water Use

Water plays an important part in our economic development by attracting visitors to the area and providing leisure activities for Citizens.








Scott Millar EDC President **Economic Development has become** a play on Readiness. The City of Hickory, as a result of planning and prudent financial management, has positioned itself as the regional infrastructure provider to serve the sites that sold to Apple, Corning, Microsoft and others and are going to serve the sites we are marketing to for our next big announcements






# **Horsford Creek Bridge**

Horsford Creek Bridge is the original covered bridge that connected Catawba and Caldwell County. It was washed away in 1916.









### Horsford Creek Bridge Replacement

This is the replacement bridge for the one that washed away in 1916 and was eventually demolished when HWY 321 was built Oxford Dam




Mighty Dynamos Manufacture Electric Current Here






Lake Hickory was created in 1927 when the Oxford Dam was built along the Catawba River. The dam is 122 feet high with an overall length of 1,200 feet. The lake covers nearly 4,223 acres with 105 miles of








#### **HWY 127 over Lake Hickory**



Narrow Bridge Once Made Travel Risky On N.C. 127



#### 1915—Silver Anniversary Edition—1940

Covers Greater Hickory, Hub of the Piedmont Invalvial Section of Western North Carolina

ESTABLISHED SEPTEMBER 11, 1915

HICKORY, N. C. SATURDAY AFTERNOON, SEPTEMBER 14, 1940

PRICE TEN CENTS

#### Lake Hickory Fast Becoming Popular Recreational Center Of Area



















#### Catawba Riversweep

Our employees are encouraged to participate in the Catawba Riversweep, the largest annual river cleanup in the Southeast. Each employee receives 3 hours of vacation time for participating.

Last year, over **1,400 volunteers** in the Southeast cleaned up **40 sites** to remove more than **60,000 pounds** of trash from our waterways in one day!







# Thank you!

Learn more about us online: <a href="https://www.hickorync.gov">www.hickorync.gov</a>



